
11TH & PARK RD. NW



11th STREET & PARK RD.

11th and Park Road NW Washington DC 20010 Square: 2841 Lot No: 95,96,98 & 99 Zone: MU-4



PGN ARCHITECTS, PLLC 210 7th Street SE - Suite 201 Washington, DC 20003 202.822.5995 (P); 202.822.0908 (F)

Sheet No.	Sheet Name			
A-00	COVER SHEET			
A-01	VICINITY PLAN			
A-02	COMPREHENSIVE PLAN			
A-03	ZONING BOUNDARY MAP			
A-04	VEHICULAR CIRCULATION			
A-05	AERIAL VIEW			
A-06	PERSPECTIVE AERIAL VIEWS			
A-07	PERSPECTIVE AERIAL VIEWS			
A-08	CELLAR FLOOR PLAN			
A-09	FIRST FLOOR PLAN			
A-10	SECOND - THIRD FLOOR PLAN			
A-11	FOURTH FLOOR PLAN			
A-12	PENTHOUSE FLOOR PLAN			
A-13	PERSPECTIVE - AERIAL VIEW			
A-14	PERSPECTIVE - STREET VIEW			
A-15	NORTH RENDERED ELEVATION			
A-16	WEST RENDERED ELEVATION			
A-17	NORTH ELEVATION			
A-18	WEST ELEVATION			
A-19	BUILDING SECTION			
A-20	BUILDING SECTION			
A-21	UNIT MATRIX			

COVER SHEET A-00

Board of Zoning Adjustment District of Columbia CASE NO.19862 EXHIBIT NO.6

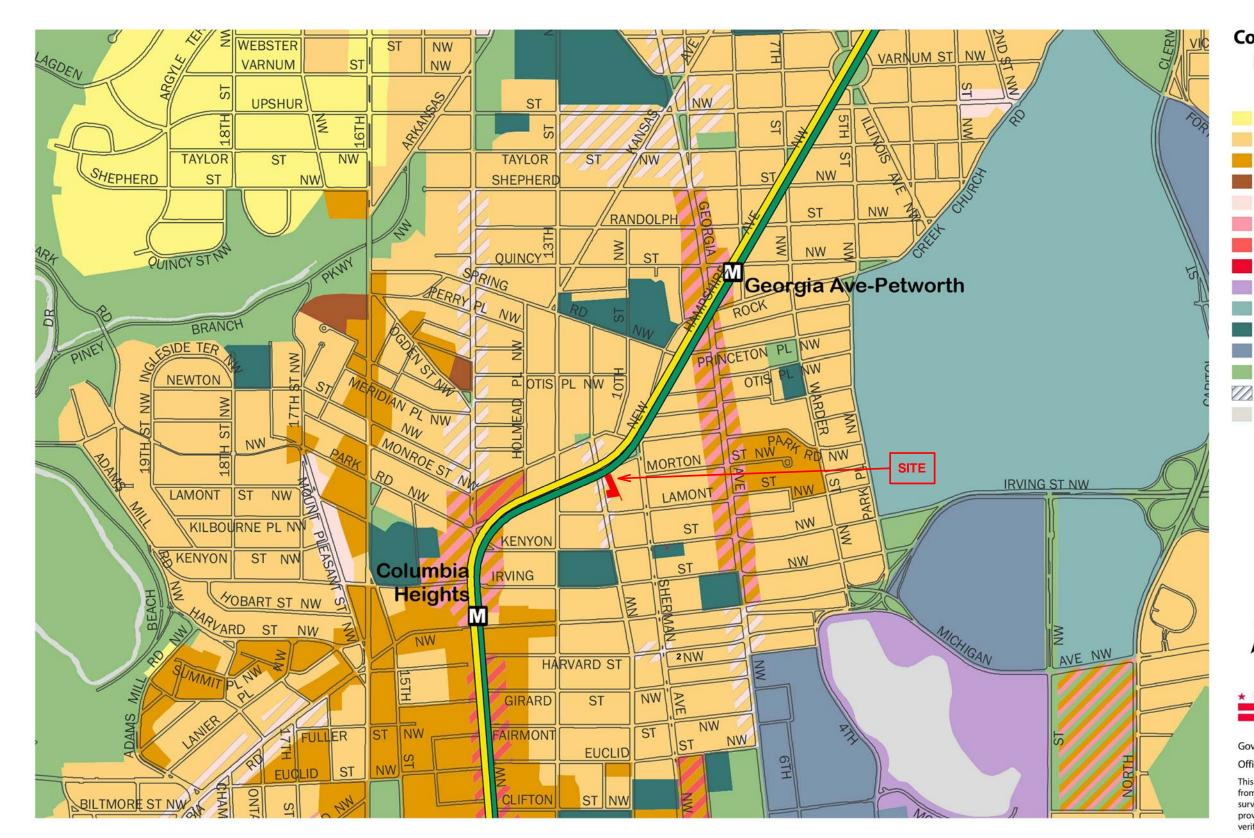


11th and Park Road NW Washington DC 20010 Square: 2841 Lot No: 95,96,98 & 99 Zone: MU-4



PGN ARCHITECTS, PLLC 210 7th Street SE - Suite 201 Washington, DC 20003 202.822.5995 (P); 202.822.0908 (F)

VICINITY PLAN A-01



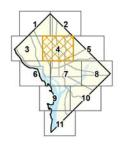
11th and Park Road NW Washington DC 20010 Square: 2841 Lot No: 95,96,98 & 99 Zone: MU-4

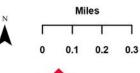


PGN ARCHITECTS, PLLC 210 7th Street SE - Suite 201 Washington, DC 20003 202.822.5995 (P); 202.822.0908 (F)

Comprehensive Plan Future Land Use Map 4

	Low Density Residential
	Moderate Density Residential
	Medium Density Residential
l.	High Density Residential
	Low Density Commercial
Ľ	Moderate Density Commercial
	Medium Density Commercial
	High Density Commercial
	Production, Distribution, and Repair
	Federal
	Local Public Facilities
	Institutional
	Parks, Recreation, and Open Space
	Mixed Land Use
	WATER





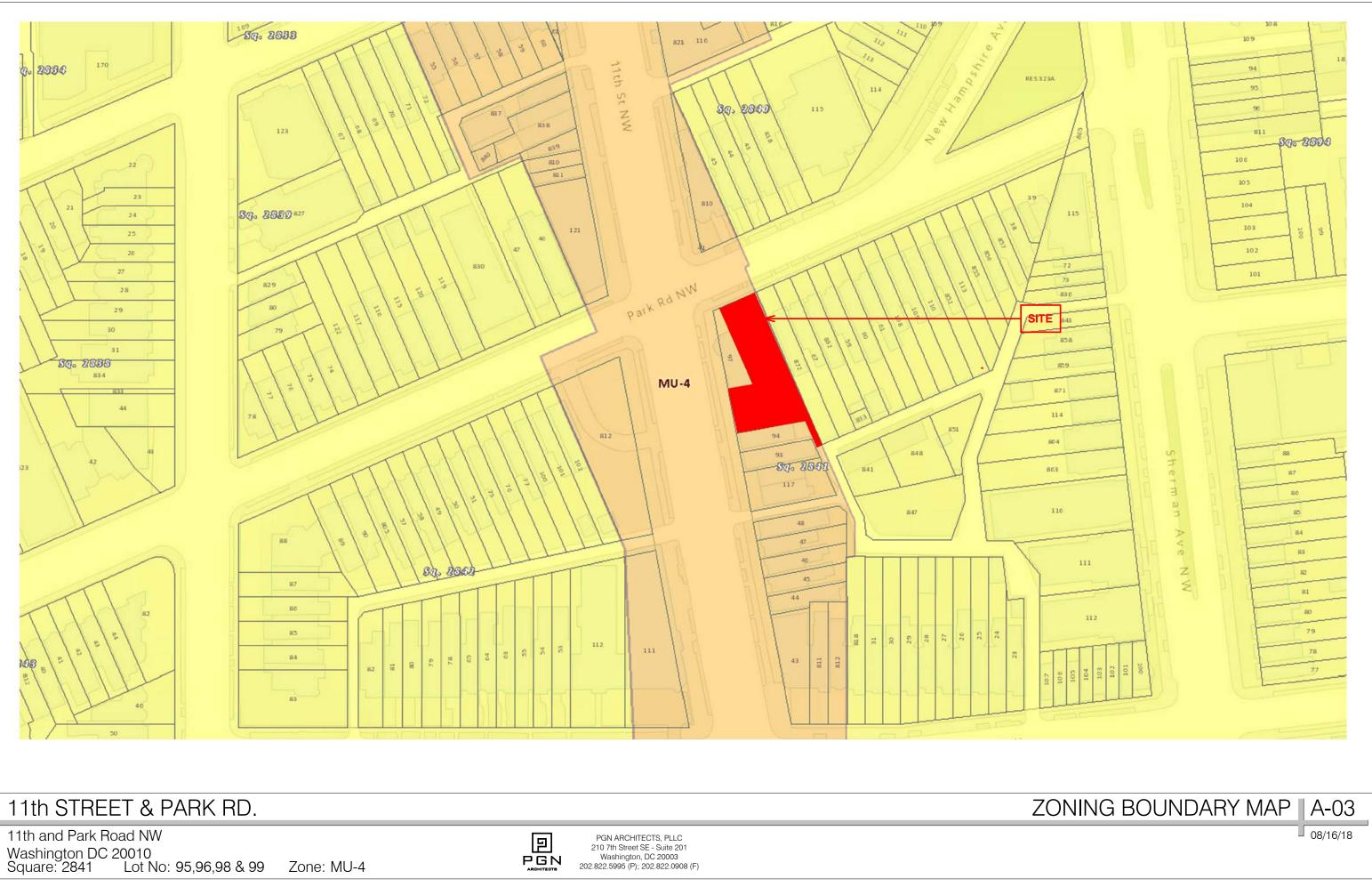


Government of the District of Columbia Office of Planning ~ January 2013

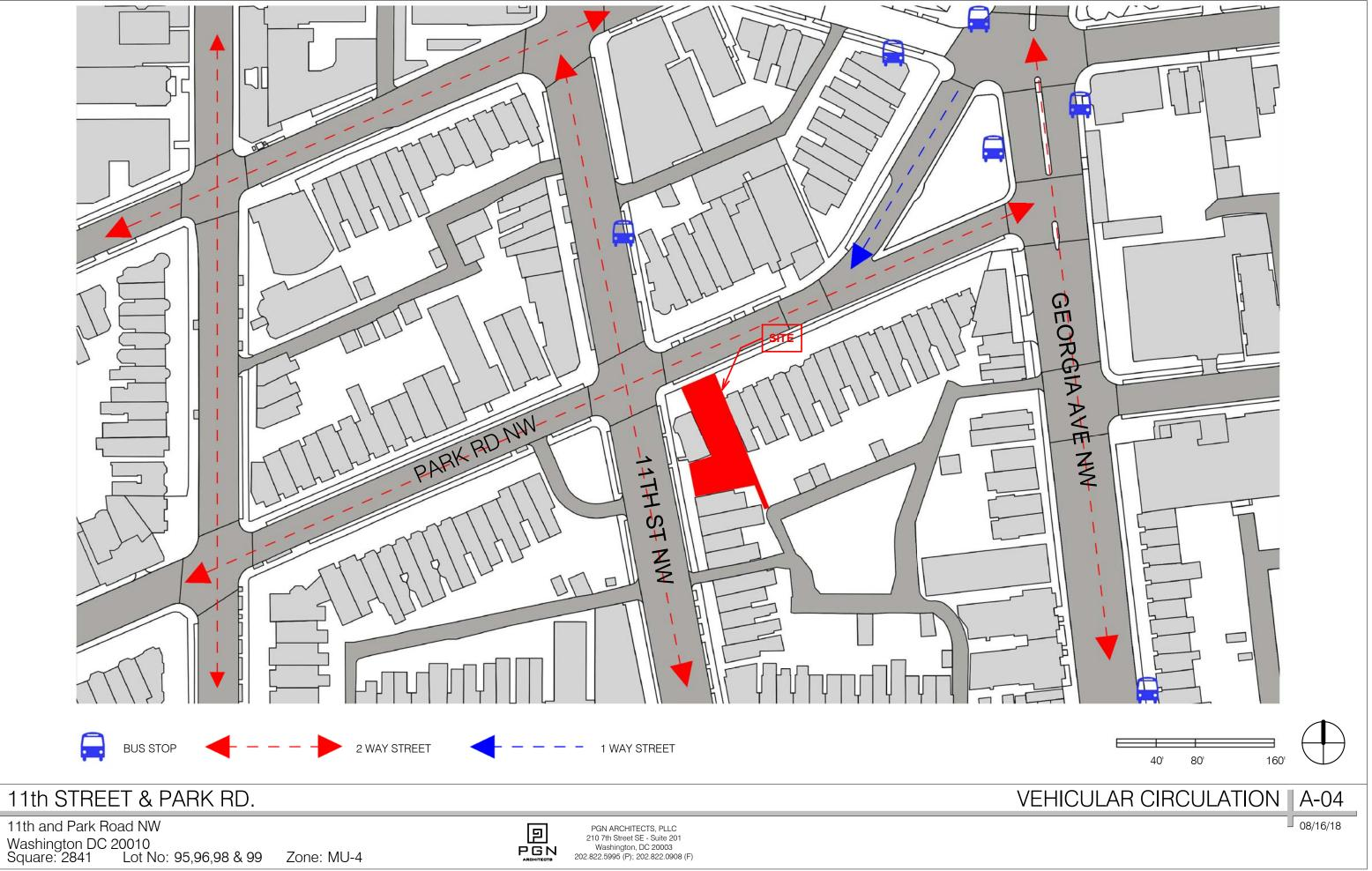
This map was created for planning purposes from a variety of sources. It is neither a survey nor a legal document. Information provided by other agencies should be verified with them where appropriate.



COMPREHENSIVE PLAN A-02









11th and Park Road NW Washington DC 20010 Square: 2841 Lot No: 95,96,98 & 99 Zone: MU-4





11th and Park Road NW Washington DC 20010 Square: 2841 Lot No: 95,96,98 & 99 Zone: MU-4









11th and Park Road NW Washington DC 20010 Square: 2841 Lot No: 95,96,98 & 99 Zone: MU-4



PGN ARCHITECTS, PLLC 210 7th Street SE - Suite 201 Washington, DC 20003 202.822.5995 (P); 202.822.0908 (F)


























11th and Park Road NW Washington DC 20010 Square: 2841 Lot No: 95,96,98 & 99 Zone: MU-4



PGN ARCHITECTS, PLLC 210 7th Street SE - Suite 201 Washington, DC 20003 202.822.5995 (P); 202.822.0908 (F)

PERSPECTIVE - AERIAL VIEW | A-13



11th and Park Road NW Washington DC 20010 Square: 2841 Lot No: 95,96,98 & 99 Zone: MU-4



PGN ARCHITECTS, PLLC 210 7th Street SE - Suite 201 Washington, DC 20003 202.822.5995 (P); 202.822.0908 (F)

PERSPECTIVE - STREET VIEW | A-14 08/16/18




11th and Park Road NW Washington DC 20010 Square: 2841 Lot No: 95,96,98 & 99 Zone: MU-4




PGN ARCHITECTS, PLLC 210 7th Street SE - Suite 201 Washington, DC 20003 202.822.5995 (P); 202.822.0908 (F)

NORTH RENDERED ELEVATION A-15 08/16/18





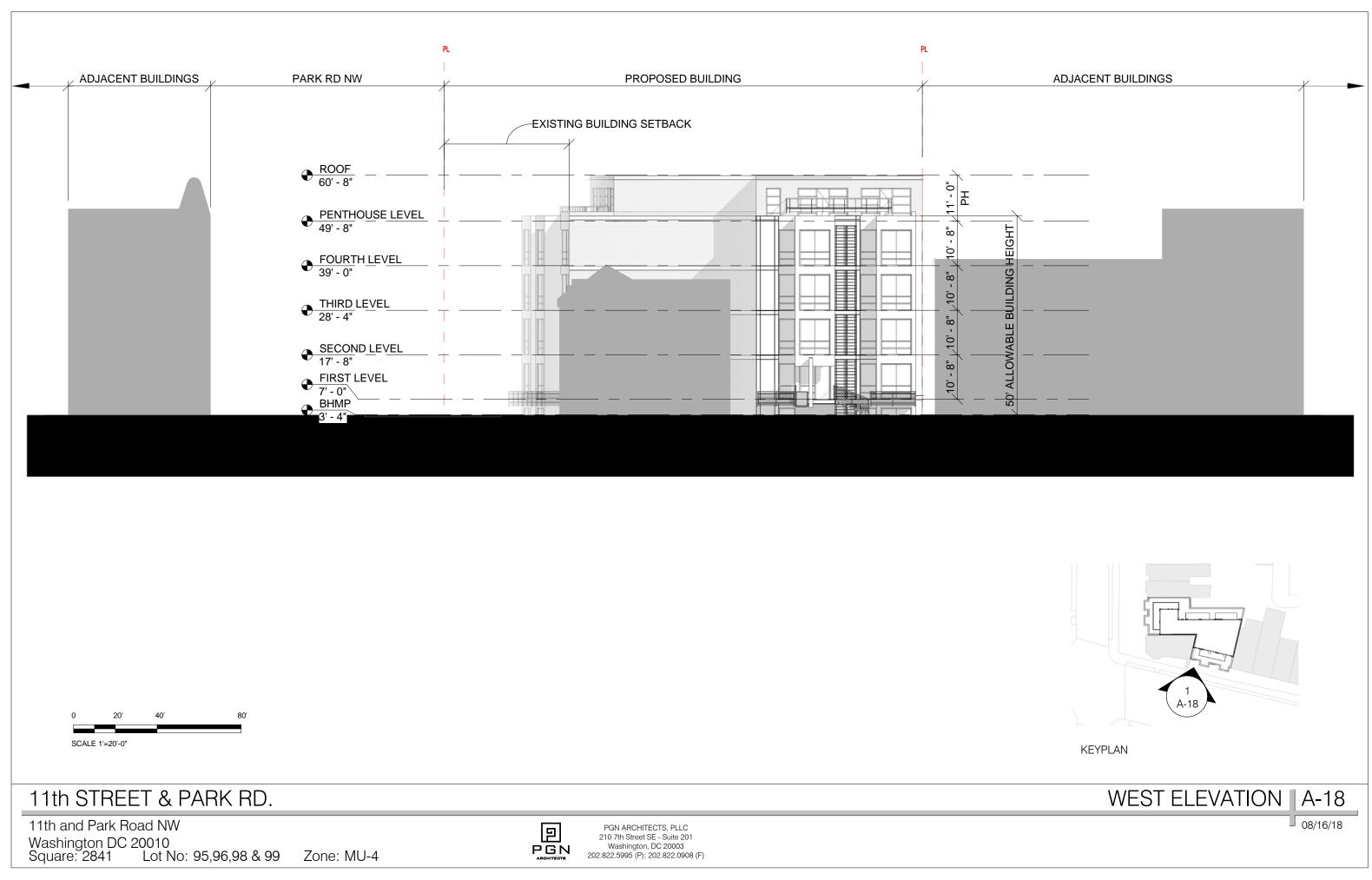


11th and Park Road NW Washington DC 20010 Square: 2841 Lot No: 95,96,98 & 99 Zone: MU-4

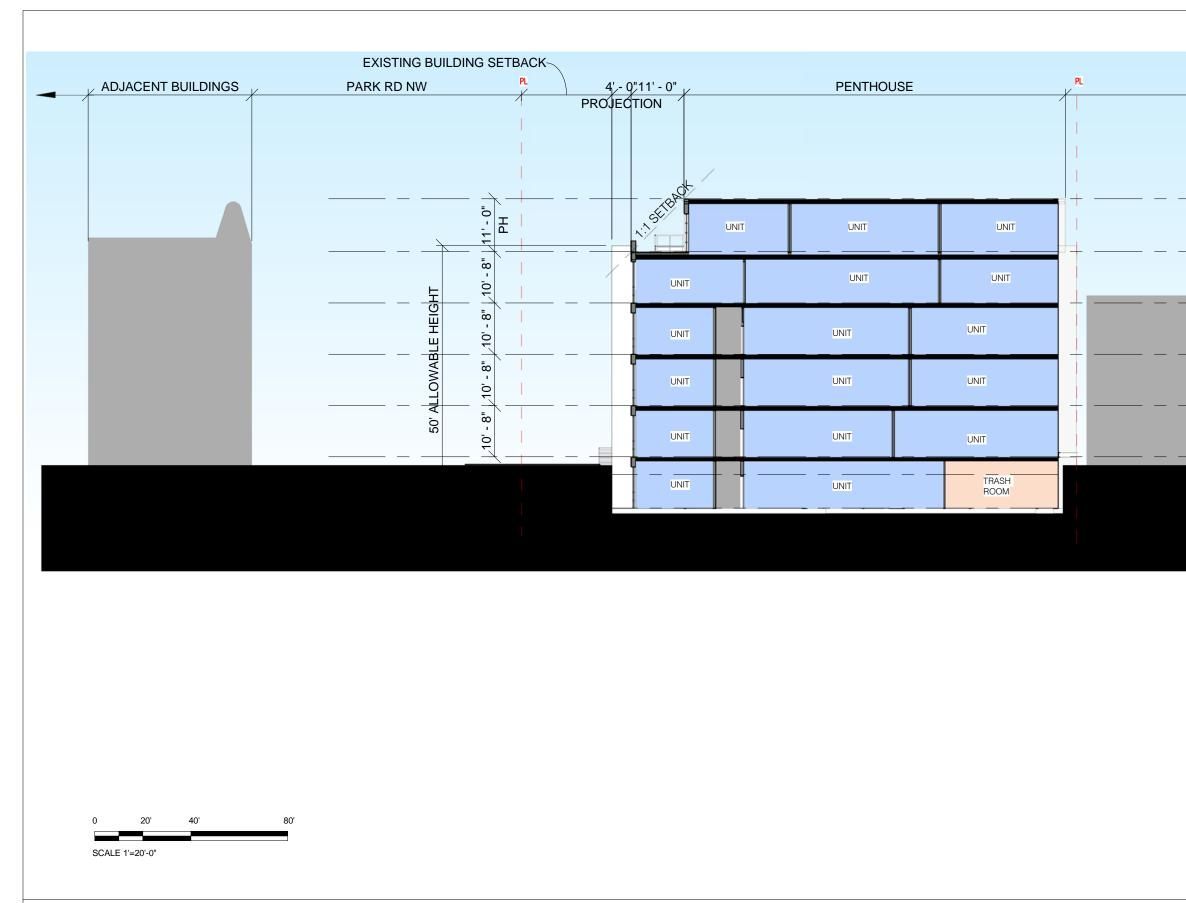


PGN ARCHITECTS, PLLC 210 7th Street SE - Suite 201 Washington, DC 20003 202.822.5995 (P); 202.822.0908 (F)

NORTH ELEVATION A-17 08/16/18



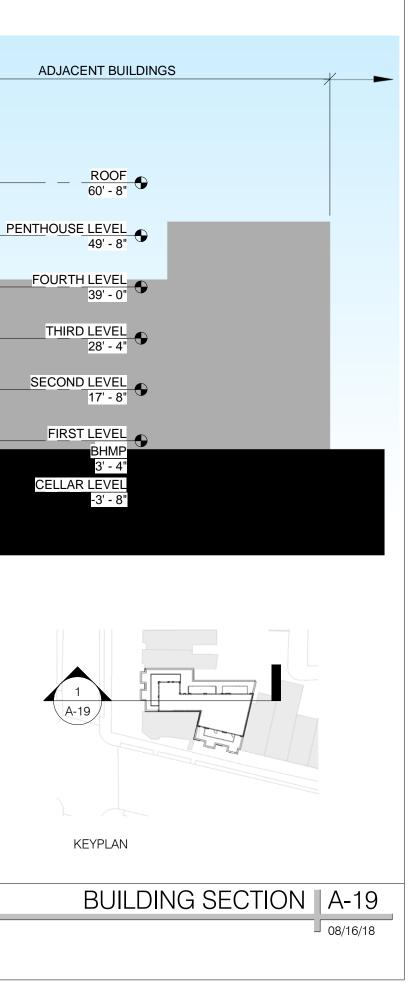


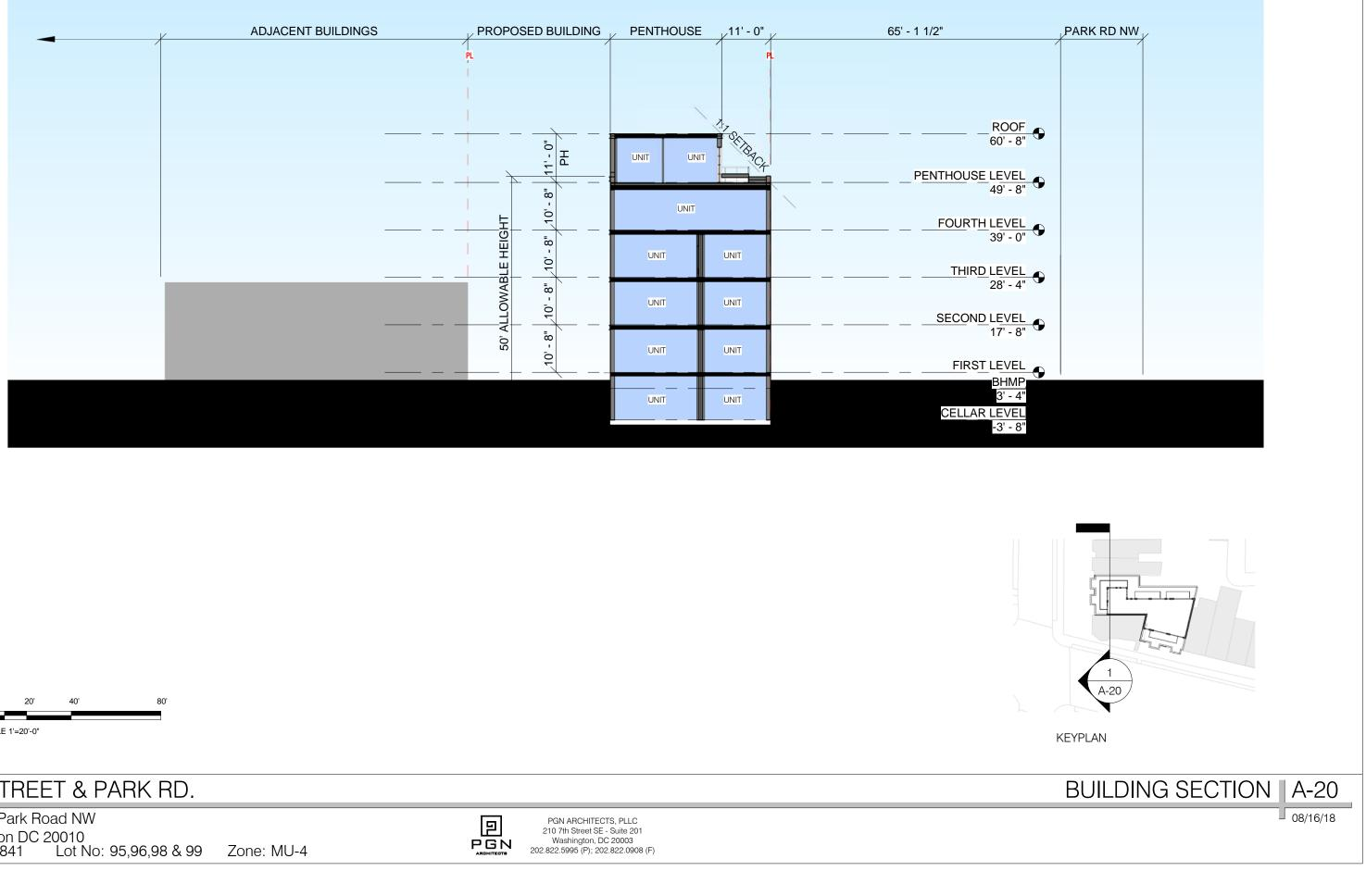


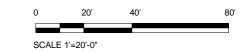
11th and Park Road NW Washington DC 20010 Square: 2841 Lot No: 95,96,98 & 99 Zone: MU-4



PGN ARCHITECTS, PLLC 210 7th Street SE - Suite 201 Washington, DC 20003 202.822.5995 (P); 202.822.0908 (F)







11th and Park Road NW Washington DC 20010 Square: 2841 Lot No: 95,96,98 & 99



08/16/18 Park Road NW

*SF measured from outside of exterior wall, center line of demising walls, inside face of corridor walls. Does not include balconies.

Building B	Unit 1	Unit 2	Unit 3	Unit 4	Unit 5	Unit 6	# of Units	Floor Net SF *Amenity and retail sf not
Floor	SF	SF	SF	SF	SF	SF		
Cellar	484	605	446	N/A	542	461	5	2,538
First	497	606	451	528	694	N/A	5	2,776
Second	497	612	475	601	546	456	6	3,187
Third	497	612	475	601	546	456	6	3,187
Fourth	1107	623	515	1014	N/A	N/A	1	3,259
Penthouse	515	458	470	511	N/A	N/A	4	1,954
Total # Of Units							26	
Total Building Net SF								16,901

*Amenities and retail square footage not included, GSF calc does NOT include bays

EFF

64% 71% 79% 79% 81% 96%

78%

Building SF	Building GSF
Cellar	3,935
First	3,935
Second	4,034
Third	4,034
Fourth	4,034
Penthouse	2,037
Building Total SF (w/ PH)	22,009
Efficiency	
Building Total SF w/o PH	16,037

li square toolage no	лп
Building Net SF	
2,538	2
2,776	
3,187	
3,187	
3,259	
1,954	
16,901	

Unit Mix	1BR	2 BR	3 BR	TOTAL
Cellar	5	N/A	N/A	5
First	5	N/A	N/A	5
Second	6	N/A	N/A	6
Third	6	N/A	N/A	6
Fourth (Duplex)	1	2	1	4
Total	23	2	1	26

Single Occupancy	
Double/Triple Occupancy	

11th STREET & PARK RD.

11th and Park Road NW Washington DC 20010 Square: 2841 Lot No: 95,96,98 & 99 Zone: MU-4



PGN ARCHITECTS, PLLC 210 7th Street SE - Suite 201 Washington, DC 20003 202.822.5995 (P); 202.822.0908 (F)

88%	23
12%	3

UNIT MATRIX A-21